Gypsies, Travellers and Travelling Showpeople Site Allocations Development Plan Document (DPD)

Preferred Options

Bath & North East Somerset Council



How to Make Comments

1.1 This document seeks your views on the preferred options for the allocation of sites for Gypsies, Travellers and Travelling Showpeople. Bath and North East Somerset Council is committed to meeting current and future needs of these communities and the sites put forward in this document offer the scope for meeting that need.

1.2 The purpose of the public consultation is to invite views on the preferred site options identified in this document. No final decisions have been made in favour of any of the sites and your views will be important in informing the final site selection.

1.3 This document is subject to public consultation between **23 May and 18 July 2012**. Bath and North East Somerset Council would like to hear your views on any aspect of this document. However, views are particularly sought on a series of questions which are raised on each of the sites set out in the main body of the document.

How to Make Comments and Submit Site Information

1.4 Hard copies of this document and response forms are available online at **www.bathnes.gov.uk/ planningfortravellers**, in all local libraries and at The Guildhall, Bath, The Hollies, Midsomer Norton, and Riverside, Keynsham.

1.5 To find out more about the Site Allocations Development Plan Document (DPD) you can visit our webpage or call the Planning Policy Team on 01225 477548. Please contact us if you have particular access needs or would like help completing the comments form.

1.6 Early community involvement will help to ensure this document better reflects the views of all those with an interest in it. If you would like to discuss the site options outlined in the document in more detail, exhibitions will be held across the District.

1.7 A response form accompanies this document. Comments can be sent by email to planning_policy@ bathnes.gov.uk, or in writing using the general response form to:

Gypsy and Traveller DPD

Planning Services PO Box 5006 Bath BA11JG

1.8 Please send your response to us by **5pm** on **18 July 2012.** This will enable us to consider responses in preparation for the next consultation document.

1.9 Please note that Bath and North East Somerset Council will only consider comments by respondents who provide their names and address. Inappropriate, offensive or racist comments will not be accepted.



2.1 Bath and North East Somerset Council has a duty to plan for the future development of the District and is committed to providing pitches for Gypsies, Travellers and Travelling Showpeople through the planning process.

2.2 The Council previously consulted on an Issues and Options paper over November 2011 – January 2012. That paper asked a series of questions about how sites should be identified and assessed for their allocation potential, and how the Council could provide any identified sites. That consultation also invited site suggestions from the public. The results of that consultation are set out in a Statement of Consultation available to download from the Council's website: www.bathnes. gov.uk/planningfortravellers

Understanding the District's needs

2.3 The need for pitches within Bath and North East Somerset has been assessed through the Gypsy and Traveller Accommodation (and Other Needs) Assessment (GTAA, 2007) which sets out an identified need for 22 permanent and 20 transit pitches over the period 2006-16. Since 2006 planning permission has been granted on a temporary basis for a single pitch; that permission will expire in 2015. No further permissions have been granted and there are no other authorised pitches in the district.

Planning for Future Needs

2.4 National planning policy (*Planning for Traveller Sites*) released in March 2012 indicates that local authorities should identify a supply of specific deliverable sites sufficient to provide five years' worth of sites against the local target, and up to 15 years supply where possible. As set out above, the Site Allocations DPD seeks to allocate sufficient land to meet the need identified in the Draft Core Strategy over the period to 2016.

2.5 The implications of the new policy document, in particular the potential need to review the West of England GTAA to take account of any more up to date evidence of existing supply and local needs, is being considered by officers and will inform future drafts of the DPD.

What is a pitch?

2.6 Gypsy and Traveller sites are made up of a number of caravan pitches and associated facilities. Although there is no national definition of what size a pitch should be, the national guidance 'Designing Gypsy and Traveller Sites' states that "an average family pitch must be capable of accommodating an amenity building, a large trailer and touring caravan...drving space for clothes, a lockable shed...parking space for two vehicles and a small garden" On average, sites usually contain approximately 1.7 caravans per pitch.



2.7 In addition to the need identified for permanent and transit pitches, the evidence base identified need for the Council to allocate land for a single yard for Travelling Showpeople. The needs of Travelling Showpeople are different to Gypsies and Travellers. Their sites usually combine residential, storage and maintenance uses, requiring space for accommodation, storage, repairing and maintaining vehicles and fairground equipment. Yards providing both residential and storage and maintenance uses are known as plots.



How sites have been identified

3.1 Six sites have been identified as having the potential to meet the accommodation needs of Bath and North East Somerset's Gypsies, Travellers and Travelling Showpeople. The background report to how those sites were assessed and selected is available to download from the Council's website www.bathnes.gov.uk/ planningfortravellers and as part of the consultation pack at all drop-in points. Site labels are for reference only and relate to the background report. They do not represent an order of preference. The number of pitches that could potentially be allocated on those sites, taking a reasoned approach to site design and impacts on surrounding areas, is greater than the level of need requiring to be met. as identified in the evidence base.

How identified sites could meet the need

3.2 The number of pitches required to meet local levels of need were identified in the Draft Core Strategy (2011) using the evidence base of the Gypsy and Traveller Accommodation (and Other Needs) Assessment (GTAA, 2007). This document seeks to allocate sufficient land to provide 22 permanent pitches, 20 transit pitches and 1 Travelling Showpeople's yard. Those figures meet the need identified in the evidence base to be met over the period 2006-2016.

3.3 Responses to the previous public consultation indicated that the Council should seek to allocate sufficient land to allow groups to live separately of one another. The six sites that are currently being consulted on have the potential to provide a possible 25 permanent and 20 transit pitches, as well as 1 yard for Travelling Showpeople. This would fulfil the identified level of unmet need set out in the Draft Core Strategy and also potentially longer term need.

3.4 A number of sites have the potential to deliver alternative pitch numbers or different pitch types. These have been identified where sites have the potential to deliver either permanent, transit or Travelling Showmen's accommodation. These options are also being consulted on and your views are welcomed on the suitability of each site for the proposed allocation.



3.5 Detailed policies on individual sites will be set out in the next stage, Pre-Submission Draft Site Allocations DPD. That will include policies relating to affordable pitch provision and mixed-use on individual sites, as well as confirming final pitch allocations.

3.6 The six sites which the Council is currently consulting on are set out in the following pages. The Council is only seeking views on the six identified sites, and not the principle of allocating sites. That principle is set out in the Draft Core Strategy and was the subject of the previous consultation.

3.7 The Council will consider the suitability of any additional sites brought forward during this consultation period, together with consultation responses, at its September Cabinet meeting. **4.1** Of the six preferred sites identified in this document as being suitable, available and achievable for development as Gypsy / Traveller pitches and Travelling Showmen's yard, two are in private ownership.

4.2 Three of the six sites


recommended here as having potential for allocation are located within the Green Belt. National policy guidance states that Traveller sites (temporary or permanent) are inappropriate development in the Green Belt and that the development of Traveller sites should not be approved "except in very special circumstances".

4.3 Very special circumstances are not defined in national policy. However, paragraph 88 of the National Planning Policy Framework (NPPF) states that "'verv special circumstances' will not exist unless the potential harm to the Green Belt by reason of inappropriateness, and any other harm. is clearly outweighed by other considerations". The Council is therefore required to undertake a balancing exercise, weighing the inappropriateness against any benefits arising from the allocation of specific land to meet need. The Council is considering the allocation of Green Belt land due to the lack of suitable sites identified outside the Green Belt to meet local need. Any other benefits of individual site development must be considered alongside this lack of suitable sites outside the Green Belt to merit verv special circumstances.

4.4 Details on each of the sites proposed as potentially suitable for site allocation are set out in this section. Further detail is included within the Detailed Site Assessment Report available to download from the dedicated webpages at **www. bathnes.gov.uk/planningfortravellers**

Questions

1 Do you have any evidence or information about any of these sites which will help Bath and North East Somerset Council to determine whether they are available, suitable and achievable for Gypsy, Traveller or Travelling Showpeople provision? (If yes, please specify)



The Preferred

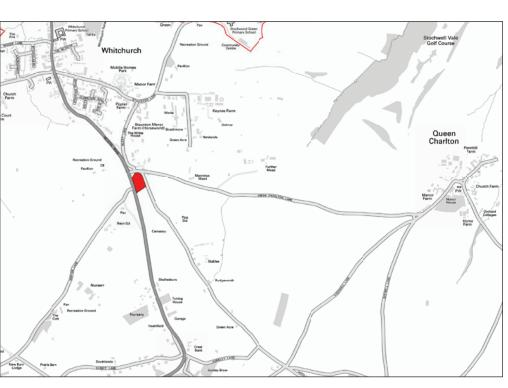
Parcel 7100, Woollard Lane, Whitchurch


Potential pitch provision: 2 permanent pitches

- The site is located just to the south of Whitchurch village boundary. It adjoins the A37 and Woollard Lane. The site is in private ownership.
- The site currently has a 5 year temporary permission for 1 pitch and ancillary development, which was granted in November 2010 (application 10/03798/FUL).
- There do not appear to be any insurmountable policy constraints to delivering this site as it is not allocated for any other purposes in either the Adopted Local Plan or Draft Core Strategy.

- The site is not constrained by flood risk or contaminated land issues.
- The site is located within the Green Belt for which purposes a permanent Gypsy site would be inappropriate development. The granting of the temporary planning permission does however indicate the site suitability for this purpose.
- The site is considered to be achievable as it is currently being used for this purpose. The allocation of this site would meet the personal needs of the current occupant and his family. The continuation of access to education and health services is also a matter to be weighed in favour of this site.

- 2a Do you agree with the Council's assessment of opportunities and constraints on Parcel 7100, Woollard Lane?
- **2b** Do you agree that the potential pitch provision be taken forward as a formal allocation?







GT.2 Old Colliery

Buildings, Stanton Wick

Potential pitch provision: 15 permanent pitches and 5 transit pitches

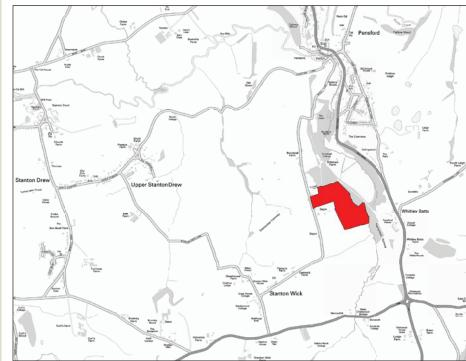
- The site is a former colliery, located outside Stanton Wick. The site is in private ownership. Only a small portion of the site would be required for development.
- The site is adjacent to a coach business and two residential properties. The previous B2 use has ceased. The site benefits from extant planning permission for conversion to a single dwelling (application ref. 05/02227/FUL).
- The site is located within the Green Belt. The site is well screened from its surroundings, and sensitive site design would prevent significant visual intrusion into the countryside.
- The existing buildings on-site present an opportunity for reuse as utility blocks and community space, which could include an education facility, and space for business use. This would make efficient use of previously developed land. The development of this site should require formal links to be made to the Avon Consortium Traveller Education Service (ACTES) and local GP services to ensure long term educational opportunities, health and well-being.
- The site would require some remediation works prior to redevelopment and occupation as a Gypsy / Traveller site.
- The site is heavily constrained by its access which is single-track in parts.
- A total of 15 permanent pitches and 5 transit pitches could be provided on this site, reflecting Government guidance on optimum site sizes for management purposes. The two pitch types could be clearly separated to ensure effective site management.

Questions

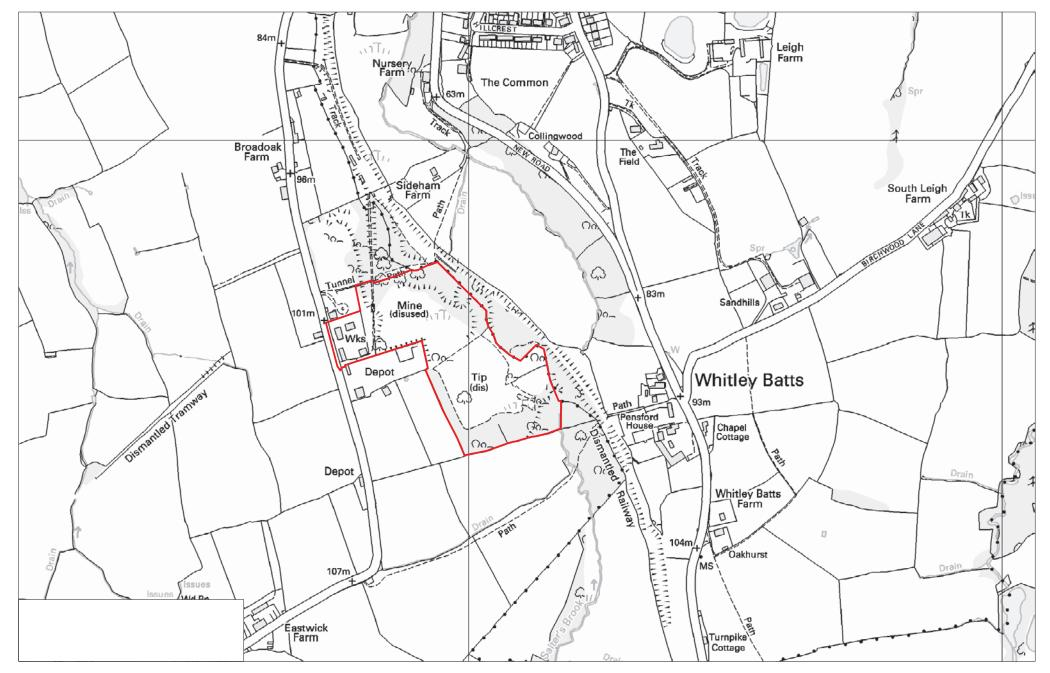
ANX JAX

Male House Farm

- **3a** Do you agree with the Council's assessment of opportunities and constraints on the Old Colliery Buildings, Stanton Wick?
- **3b** Do you agree that the potential pitch provision be taken forward as a formal allocation?



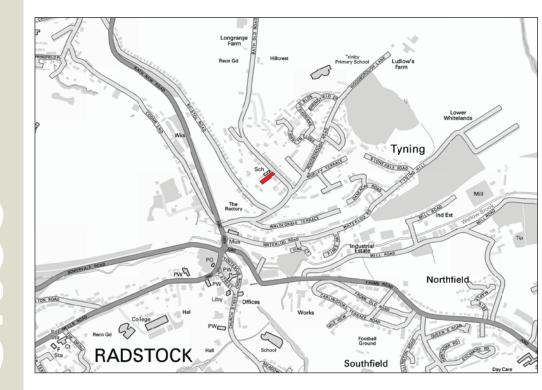




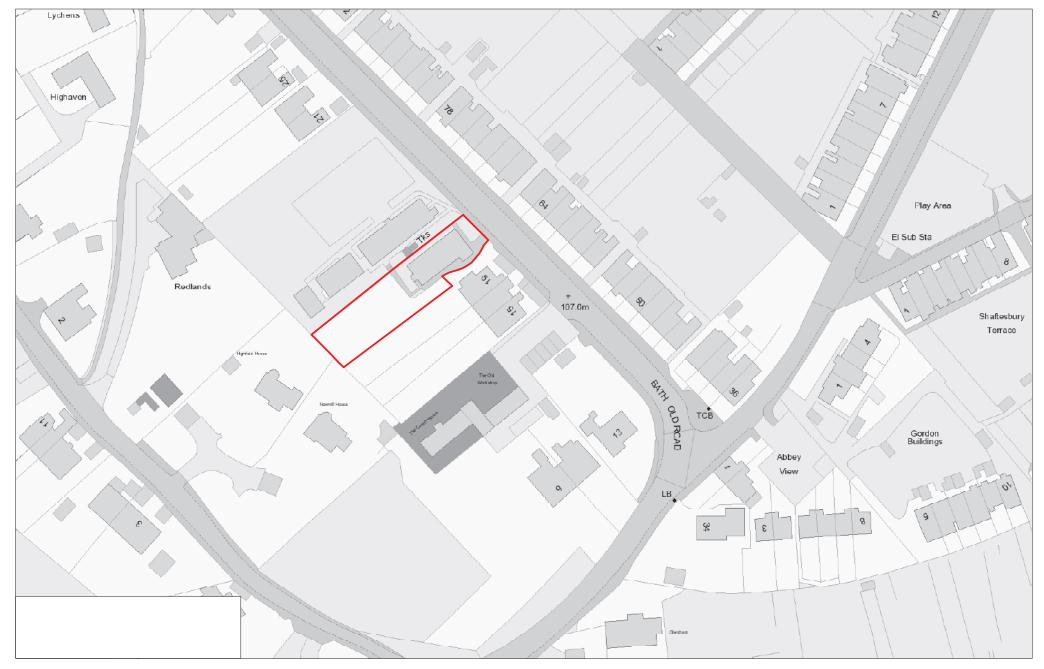
Former Radstock Infant School canteen, Radstock

Potential pitch provision: 2 permanent pitches

- The site contains a redundant building, formerly part of the Radstock County Infants School. Its reuse as a permanent Gypsy site would make efficient use of previously developed land.
- The site is not within the Green Belt and has excellent access to local services and facilities.
- Access to the site may require works to improve visibility.
- Development of this site within the Radstock Conservation Area, and surrounded by residential properties would require sensitive pitch design to maximise residential amenity and privacy. Existing screening at the site would assist with this aim.
- The development of this site would meet a need for a small residential (permanent) site.
- The site is available for redevelopment but would require some demolition and potentially remediation works to make acceptable for residential use.



- **4a** Do you agree with the Council's assessment of opportunities and constraints on the Former Radstock Infant School canteen, Radstock?
- **4b** Do you agree that the potential pitch provision be taken forward as a formal allocation?



Station Road, Newbridge

Potential pitch provision: 1 Travelling Showmen's Yard *Alternative pitch provision:* 6 permanent pitches

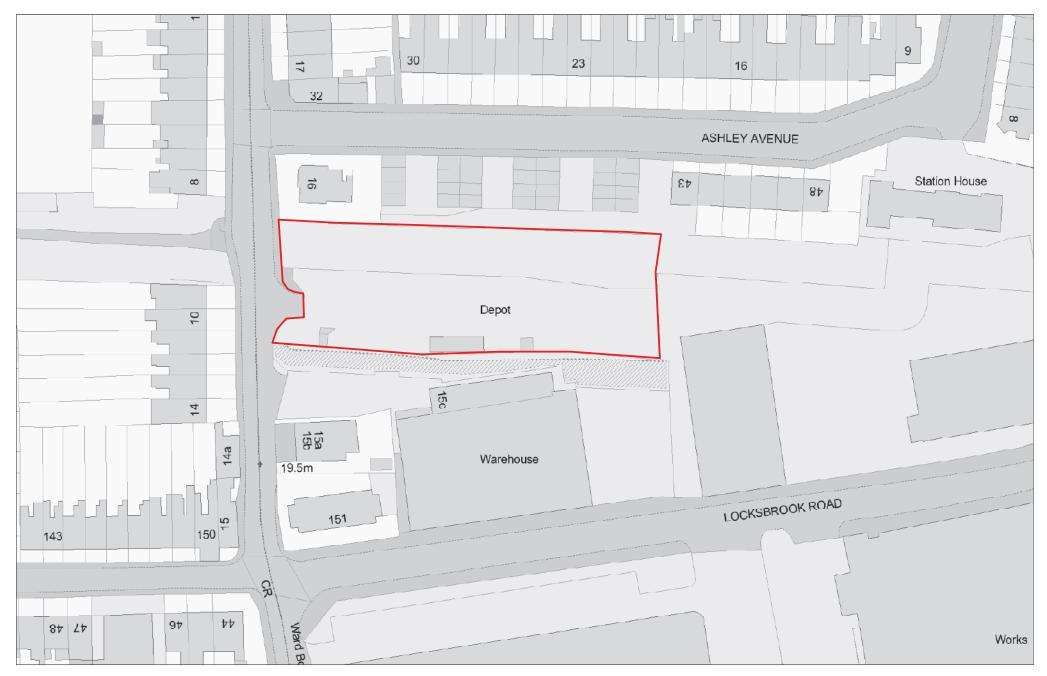
- The site is located within the existing employment site Locksbrook Industrial Estate in Newbridge, Bath. The site is a regularly shaped, vacant parcel of land that is fenced in and has access via Station Road.
- The site is adjacent to commercial buildings to the south and residential properties and garages to the north and west.
- The site benefits from existing access from Station Road.

- Remediation works may be required prior to development and occupation of the site due to its former use as a coal depot yard.
- The presence of hardstanding indicates potential redevelopment for business use, in particular the storage of vehicles / equipment for Travelling Showpeople.
- There is considered to be no landscape impact as the site is located within a built up area and is well screened from the surrounding residences and commercial buildings by mature tree cover.

Preferreo Sites reo



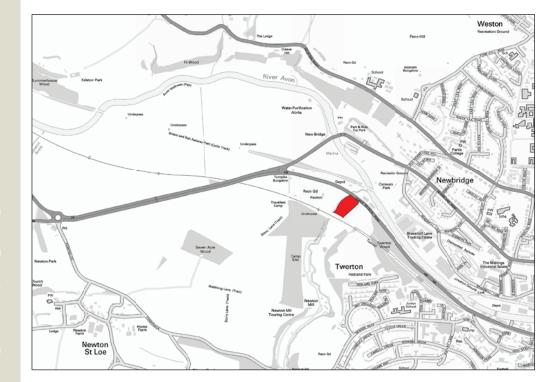
- **5a** Do you agree with the Council's assessment of opportunities and constraints at Station Road, Newbridge?
- **5b** Do you agree that the potential pitch provision be taken forward as a formal allocation?



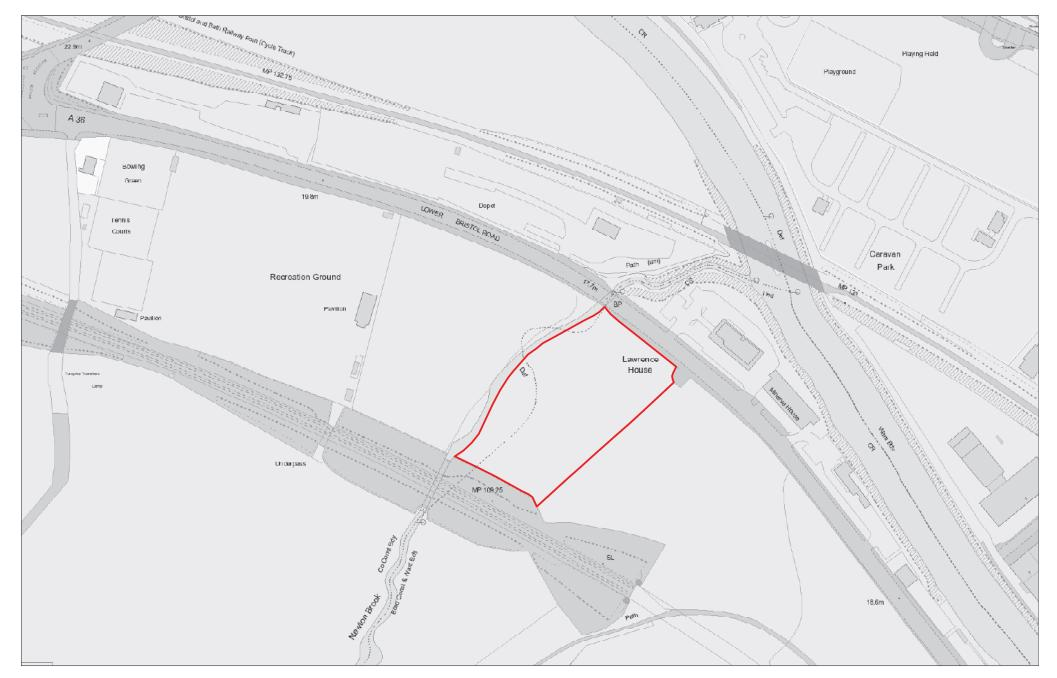
Lower Bristol Road, Twerton

Potential pitch provision: 15 transit Alternative pitch provision: 14 permanent pitches

- The site is outside and does not adjoin Road calming and other the existing development boundary of Bath. It adjoins the Lower Bristol Road (A36) to the north, a recreation ground to the west and green open space to the east. The site is currently occupied by an unauthorised, but tolerated Traveller encampment.
- The site is set within the Green Belt and the setting of the World Heritage Site (WHS). The site lies adjacent to the Carrs Wood Local Nature Reserve (LNR) and is designated a Site of Nature Conservation Interest (SNCI).
- improvement measures are required to establish safe access to this site. This has cost implications for site development.
- The site is very well located for access to the wider highway network which makes it favourable for use as a transit site. The site size would also enable the provision of a site warden's office or dwelling, should this be required.
- The site is in Council ownership but is available for development now.



- 6a Do you agree with the Council's assessment of opportunities and constraints on Lower Bristol Road, Twerton?
- 6b Do you agree that the potential pitch provision be taken forward as a formal allocation?



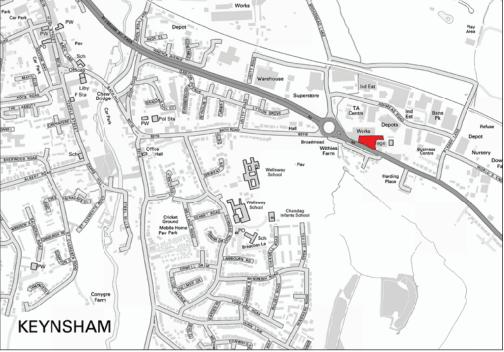
GT.14 Land near Ellsbridge House, Keynsham

Potential pitch provision: 6 permanent pitches Alternative pitch provision: 15 transit pitches

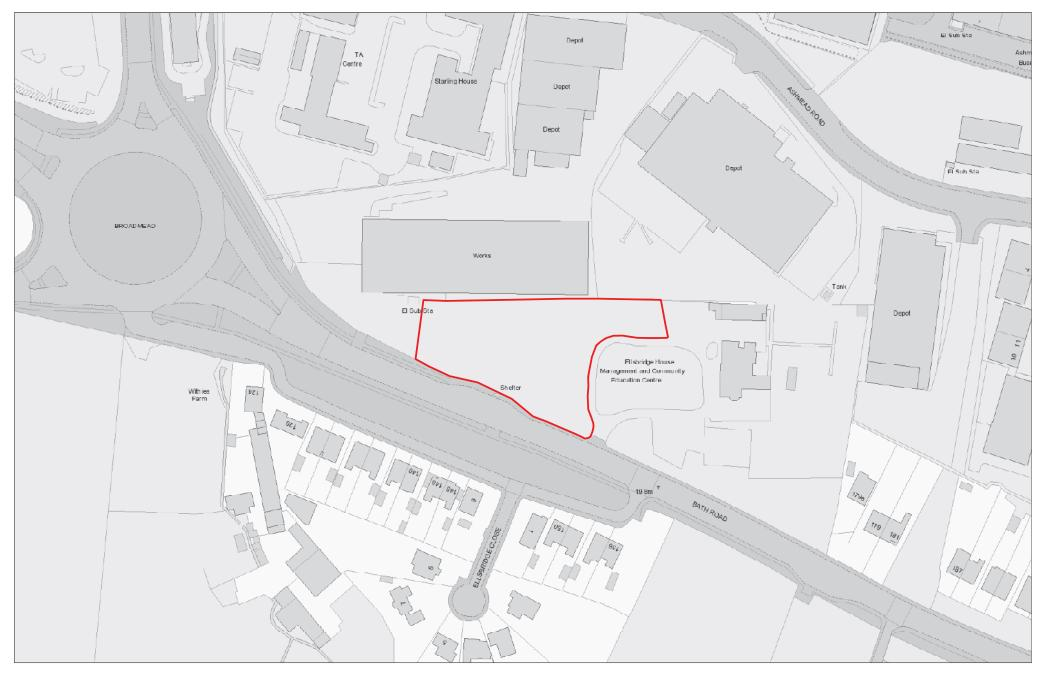
- The site is a wooded area of land fronting the A4 Bath Road to the south of industrial buildings at the roundabout junction with Broadmead Lane and the B3116. The site is covered by mature trees.
- The site has good access to local services and amenities.
- The site is adjacent to the Grade II Listed Building, Ellsbridge House. Development at this location would have an impact on the setting of that building.

- The site is located outside the Green Belt and is to be favoured on this basis as one of the few urban preferred sites for allocation.
- The site is very well located for access to the wider highway network. Access on to the site would have to be established from either the A4 Bath Road or the adjoining access to Ellsbridge House. This may incur costs associated with relocation of the bus stop to the front of the site.
- The site is in Council ownership but is available for development now.

Sites reference



- **7a** Do you agree with the Council's assessment of opportunities and constraints on land near Ellsbridge House, Keynsham?
- **7b**Do you agree that the potential pitch provision be taken forward as a formal allocation?



Allocation

Land identified as appropriate for a specific land use and safeguarded for that purpose through a Development Plan Document.

Amenity Building

There is no single definition of an amenity building but Government quidance states that they should include a minimum of: hot and cold running water; electricity supply; separate toilet; a bath/shower room; and a kitchen and dining area.

Authorised Site

A site which has planning permission for use as a Gypsy and Traveller site.

Brownfield

Also described as previously developed land. Previously-developed land is that which is or was occupied by a permanent structure, including the curtilage of the developed land and any associated fixed surface infrastructure.

Caravan

Any structure designed or adapted for human habitation that is capable of being moved from one place to another. Twin-unit caravans shall not be treated as not being (or not having been) a caravan by reason only that it cannot lawfully be moved on a highway when assembled.

Core Strategy

The principal Development Plan Document (DPD) within the Local Development Framework which sets the long term vision, spatial strategy and core policies for shaping the future development of the District to 2026. All other DPDs have to be in conformity with it.

Development Plan Document (DPD) The key statutory documents within the Local Development Framework. These have to go through rigorous procedures of community involvement. consultation and independent examination being adopted.

Emergency Stopping Place

A licensed short-term Gypsy and Traveller site (or sometimes a 'tolerated' but unauthorised location) to which Gypsies and Travellers can be directed when in need. Fewer facilities are available than on transit sites and usually residents would only be able to remain at such a site for a few davs.

Equality Impact Assessment

The process of appraising the equalities effects of plans, strategies and policies on different groups within spatial planning strategy for an area. the community. The primary concern is to identify any discriminatory or negative consequences.

Green Belt

Areas of land where development is particularly tightly controlled with the purpose to check the unrestricted sprawl of large built-up areas; to prevent neighbouring towns coalescence; to assist in safeguarding the countryside from encroachment; to preserve the setting and special character of historic towns; and to assist in urban regeneration by encouraging the recycling of derelict and other urban land.

Gvpsv and Traveller

For the purposes of this document. the term is used to refer to all Romany Gypsies and Irish Travellers, as well as other groups that adopt a nomadic way of life. It does not include Travelling Showpeople.

Household

The typical housing need and census category of 'household unit' is defined as people who share either living space or at least one meal a day together.

Local Development Framework (LDF)

A series of planning documents that, when adopted, will set the long term This will replace the Local Plan.

Local Plan

Sets out policies which quide how and where development should take place up to 2011. It will eventually be replaced by the Local Development Framework.

Mixed Use Sites

Sites that accommodate both residential and business uses. Business use may, for example, include the keeping of tools for employment in landscaping,

Mobile Home

Legally a caravan, but not usually capable of being moved by towing. Residential mobile homes are usually of a large size and may resemble either static holiday caravans or chalets.

Permanent / Residential Site

Authorised site intended for long-stav use by residents. No maximum length of stay is set unless planning permission is on a temporary basis.

Pitch

Area of a Gypsy / Traveller site where a single household live. Pitches may vary between those large sites. enough for one residential trailer (or mobile home) and one touring (small) trailer to those spacious enough to hold one or two large mobile homes and several 'tourers' as well as working vehicles. On public (socially provided) sites rented pitches tend to be smaller and are easily delineated by fencing. On private family sites where several related households may own the site it may be less easy to identify separate pitches / plots.

As pitch sizes vary considerably between public (socially provided) and private sites, pitch requirements are described in terms of one pitch per household rather than specifying how many caravans / mobile homes should be accommodated on a pitch. Accordingly, a large household with a number of children may require more than one pitch if living on a public (or private rented) site with limited pitch size.

Plot

Used with reference to Travelling Showpeople sites. A piece of around large enough to accommodate a single accommodation unit, and may include space for the storage and maintenance of equipment. A group of plots may be referred to as a vard.

Site

An area of land laid out and used for Gvpsv and Traveller caravans. Sites vary in type and size and can range from one-caravan private family sites on Gypsy and Traveller's own land to large scale private and local authority

Sustainability Appraisal

The process of appraising the social. economic and environmental effects of plans, strategies and policies.

Tolerated Site

An unauthorised development or encampment may be 'tolerated' for a period of time during which no enforcement action is taken.

Trailer

Gypsies and Travellers generally use the term 'trailer' for caravans.

Transit Site

Authorised site intended for shortterm use by those in transit to other areas. The site is permanent but people who stay on it may only do so for a temporary period (normally for up to three months). Normally these sites have fewer facilities than permanent/residential sites.

(New) Traveller

Term used here to refer to people who Yard have adopted a nomadic or seminomadic lifestyle living in moveable dwellings who are not ethnic Gypsies or Travellers. The neutral term 'Traveller' is preferred.

Travelling Showpeople

Members of a group organised for the purposes of holding fairs, circuses or shows (whether or not travelling together as such). Most Travelling Showpeople are members of the Showmen's Guild of Great Britain.

Unauthorised Development

A Gypsy and Traveller site established on Gypsy- and Traveller-owned land without appropriate planning permission or site licence.

Unauthorised Encampment

A piece of land where Gypsies and Travellers reside without planning permission. The land is not in the ownership of those involved in the encampment.

World Heritage Site

A cultural or natural site of outstanding value inscribed on the UNESCO (United National Educational. Scientific and Cultural Organisation) List. The City of Bath was inscribed on the List in 1987.

Term used for a **pitch** or **site** occupied by Travelling Showpeople, Gypsies and Travellers may also use the term for a small **site** or a house with land which can accommodate trailers.

For more information on the Site Allocations DPD and the Local Development Framework please contact the Planning Policy team at: planning_policy@bathnes.gov.uk

This document can also be viewed on our website: www.bathnes.gov.uk/planningfortravellers

The Site Allocations DPD can be made available in a range of languages, large print, Braille, on tape, electronic and accessible formats by contacting Planning Policy on: **Telephone: 01225 477548 Fax: 01225 394199**

Maps are reproduced from the Ordanance Survey mapping with the permission of the Controller of Her Majesty's Stationary Office © Crown copyright and may lead to prosecution or civil proceedings. Liscence number 100023334

Design by SteersMcGillanEves www.steersmcgillaneves.co.uk