

Planning Policy
Planning Services
Bath & North East Somerset Council
PO Box 5006
Bath
BA1 1JG

Direct line:(01225) 47617 **Minicom:** (01225) 477535

E Mail: planning_policy@bathnes.gov.uk

Date: 10th September 2014

Dear Sir/Madam

Application to designate the Whitchurch Neighbourhood Area

An application for the designation of Whitchurch neighbourhood area has been received from Whitchurch Parish Councils.

Please note this is a formal regulatory stage on the designation of the neighbourhood area and not consultation on the neighbourhood plan itself which may follow in due course.

Comments can be made on the application during the consultation period starting on Wednesday 10th September 2014-22th October 2014

Following this consultation period Bath & North East Somerset Council will consider the comments received in determining the application to ensure that the area is appropriate. The decision will be published on the Council's website.

To make a representation on the proposed neighbourhood area we encourage people to view the consultation on-line www.bathnes.gov.uk/neighbourhoodplanning

You can respond to the consultation by emailing us at <u>planning policy@bathnes.gov.uk</u> or write to us at the address above. Please note that your comments will be kept on a public file and they may be reproduced publicly.

If you have any questions please do not hesitate to get in contact.

Yours faithfully,

Lisa Bartlett

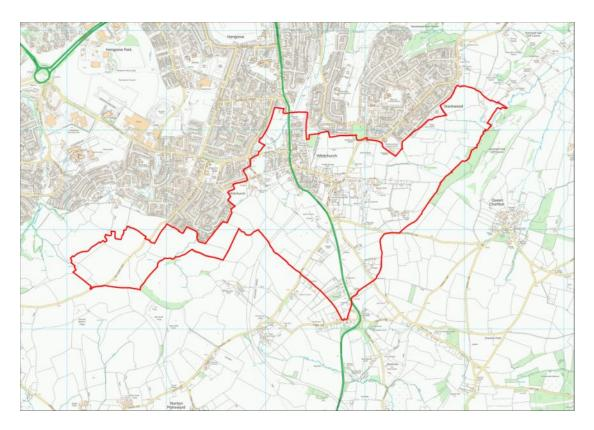
Divisional Director Planning Development



The Neighbourhood Planning (General) Regulations 2012

Application for Designation of Whitchurch Neighbourhood Area

We have received an application for the designation of Whitchurch Parish as a neighbourhood area from the Parish Council.



Reproduced from the Ordnance Survey mapping with the permission of the Controller of Her Majesty's Stationary Office © Crown Copyright. Unauthorised reproduction infringes Crown copyright and may lead to prosecution or civil proceedings. License number 100023334

Proposed Whitchuch Neighbourhood Area

You can view and make comments on this proposal on our website at: www.bathnes.gov.uk/neighbourhoodplanning

You can also make comments by email (planning_policy@bathnes.gov.uk) or by writing to us at Planning Policy (Neighbourhood Planning), PO Box 5006, Bath, BA1 1JG.

THE CLOSING DATE FOR COMMENTS IS: 17:00 Wednesday 22nd October 2014





planning policy@bathnes.gov.uk 01225 477548

www.bathnes.gov.uk

Application to Designate a Neighbourhood Area

(for Parish / Town Councils)
Localism Act 2011

Neighbourhood Planning (General) Regulations 2012

Please Note: Before completing this application, all groups are urged to consult Bath & North East Somerset's Neighbourhood Planning Protocol (available online and from the One-Stop-Shop on Manvers Street, Bath). This document sets out the purpose of and procedure for designating a neighbourhood area and drafting a neighbourhood plan or neighbourhood development order. It is important that you read this guidance as incorrect completion will delay the processing of your application.


Please note that <u>all</u> the information provided on this application form and in supporting documents will be published on the Authority's website. If you require any assistance, advice or clarification, please contact the Planning Policy team.

[Please write in block capitals and black ink]

1) Name of Neighbourhood Area							
WHITCHURCH PARISH							
	wn Council Chair Details						
Title: MR	First Name: ASHTON						
Surname:	BROAD						
House / Flat:	157						
Address 1:	BRISTOL ROAD	BRISTOL ROAD					
Address 2:	WHITCHURCH						
Address 3:							
Town:	BRISTOL	BRISTOL					
County:	BATH & NORTH EAST SOMERSET						
Postcode:	BS14 OPU						
Daytime Number	01275 832148						
Mobile Number:							
Email:	ashtonbroad@tiscali.co.uk						
3) Relevant Body: Please confirm that you are the relevant body to undertake neighbourhood planning in your							
area in accordance with section 61G of the 1990 Act and 5C of the 2012 Regulations							
Yes:		HITCHURCH PARISH COUNCIL					
No:							



4) Extent of Area: Please indicate below and attach an OS plan showing the intended extent of the area.								
	vn Boundary area:	Esti	WHOLE PARISH BOUNDARY					
Part of Parish / Tov	vn Boundary area:							
laint with neighbo	ouring Parish within B&NES: (Please comp	alota details in						
	applying as joint parishes)	Mete details in						
Please describe below why you considered the extent of the neighbourhood area is appropriate (100 words max)								
THE WHOLE OF THE WHERE RESIDENTS	AREA IS THE PARISH BOUNDARY COVER OF WHITCHURCH VILLAGE WILL BE ABLE T	ED BY WHICHURCH PA O GIVE THEIR VIEWS A	RISH COUNCIL AND IS AN AREA ND OPINIONS ON.					
5) Intention	of Neighbourhood Aroge							
 5) Intention of Neighbourhood Area: Please indicate which of the following you intend to undertake within your neighbourhood area. Neighbourhood Development Plan: YES								
Neighbourhood De	evelopment Order:							
Community Right t	o Build Order:	0						
6) Additiona	l joint Parish Details:		clerk's details for each parish.					
6) Additiona			clerk's details for each parish.					
6) Additional	l joint Parish Details: applying with an adjoining parish or pa		clerk's details for each parish.					
6) Additional If you are	l joint Parish Details: applying with an adjoining parish or pa	rishes please give the						
7) Declaration I / we here plan.	I joint Parish Details: applying with an adjoining parish or pa	rishes please give the	on this form and the accompanying					
7) Declaration I / we here plan.	pin parish Details: applying with an adjoining parish or parish or parish or parish and adjoining parish or parish or parish or parish and adjoining parish or parish or parish and adjoining parish or parish	rishes please give the	on this form and the accompanying					



Bath & North East Somerset Council

Notification of Decision Regarding the Application for Designation of Whitchurch Neighbourhood Area under section 61G of the Town and Country Planning Act 1990 as amended.

Applicant:

Whitchurch Parish Council

Application:

Application for the Designation of Whitchurch Neighbourhood Area

Pursuant to the Bath & North East Somerset Council's *My Neighbourhood: A Neighbourhood Planning Protocol for B&NES*, the Divisional Director: Planning and Transport is authorised to consider area designation applications for Neighbourhood Planning and if appropriate approve applications.

Decision:

The Designation of the Whitchurch Neighbourhood Area is approved in accordance with section 61G of the Town and Country Planning Act 1990 as amended for the purposes of Neighbourhood Planning. The reasons for this decision are set out in the accompanying 'Neighbourhood Area Designation Application Report'.

Signed:

Lisa Bartlett

Divisional Director: Planning Development

Dated: 3rd November 2014

Bath & North East Somerset Council

Neighbourhood Area Designation Application Report – Officers Decision acting under delegated powers

Date of application advertisement Date of decision Name of proposed Neighbourhood Area 10th September 2014 22nd October 2014 Whitchurch Parish Area

1. Introduction

1.1 Pursuant to the Bath & North East Somerset Council's My Neighbourhood: Neighbourhood Planning Protocol, the Director for Planning and Transport is authorised to consider area designation applications for Neighbourhood Planning and if appropriate approve applications.

2. Background

- 2.1 The power to designate a Neighbourhood Area is exercisable under section 61G of the Town and Country Planning Act 1990. Under Regulation 5(1) of The Neighbourhood Planning (General) Regulations 2012 (which came into force on 6 April 2012) an area application has to include a map which identifies the area to which the application relates, a statement explaining why this area is considered appropriate to be designated as a neighbourhood area and a statement that the body making the application is a relevant body for the purposes of section 61G(2) of the 1990 Act.
- 2.2 Whitchurch Parish Council is the 'relevant body' (for the purposes of section 61G (2) of the Town and Country Planning Act 1990) and submitted an application for the designation of Whitchurch Neighbourhood Area. The application is for the whole parish area to be designated as a Neighbourhood Area for the purposes of Neighbourhood Planning and so satisfies section 61G(3) of the Act. The submission of the application complied with the regulations.

3. Procedure

- 3.1 Under section 61H of the 1990 Act whenever a local planning authority exercises powers under section 61G to designate an area as a neighbourhood area, consideration must be given to whether the authority should designate the area concerned as a business area. The designation of the specified area can only occur if the authority considers that the area is wholly or predominately business in nature [Section 61H (3)].
- 3.2 If the application for the Designation of this Neighbourhood Area is approved, then Regulation 7(1) of the Neighbourhood Planning (General) Regulation 2012 requires the designation to be publicised. If the application is refused, reasons must be given under 61G(9) of the 1990 Act and Regulation 7(2) of the Regulations requires the decision to be publicised.

4. Consideration as to whether or not to designate

4.1 In determining the application for the designation as a Neighbourhood Area. Regard must be had to the desirability of designating the whole area.

- 4.2 The issue is whether or not the specified area is an 'appropriate area to be designated as a Neighbourhood Area'.
- 4.3 The fact that the designation of the Whitchurch Neighbourhood Area would allow a Neighbourhood Plan to be prepared does not form part of the determination of this application.

5. Reasoning for Designation

- 5.1 The proposed area for designation which includes the whole parish is considered appropriate, as it will enable a Neighbourhood Plan to allocate and identify non-strategic development sites across the plan area and to provide a locally distinctive policy framework to complement that provided by the emerging B&NES Core Strategy.
- 5.2 The specified area falls completely within the Council's area.
- 5.3 The application for designation as a Neighbourhood Area was publicised for over six weeks between 10th September and 22nd October 2014.
- 5.4 No responses were received within the consultation period.

6. Conclusion

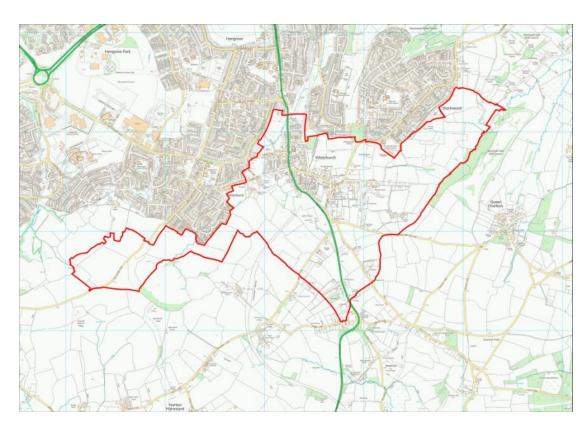
- 6.1 It is considered that the specified area is coherent, consistent and appropriate in planning terms and is an 'appropriate area to be designated as a neighbourhood area'.
- 6.2 The specified area is not wholly or predominantly business in nature and so it is inappropriate to designate it as a business area.
- 6.3 It is also considered that it is not desirable that only part of the parish area be designated.
- 6.4 The specified area without modification should be designated as a Neighbourhood Area for the reasons set out in the application. The area represents the built area which is being planned for with the objective of identifying and allocating development sites within the identified neighbourhood area and is appropriate in planning terms.
- 6.6 A copy of this report will be sent to Whitchurch Parish Council.

7. DECISION

7.1 The Designation of Whitchurch Neighbourhood Area is approved in accordance with section 61G of the Town and Country Planning Act 1990 as amended for the purposes of Neighbourhood Planning.

Decision Regarding the Application for Designation of Whitchurch Neighbourhood Area under section 61 (G) of the Town and Country Planning Act (as amended)

- 1. I have no private interests to declare in respect of this matter which would prevent me from determining this application.
- 2. I hereby exercise power under section 61G of the Town and Country Planning Act 1990 (as amended) ("the Act") and all other powers delegated to me to designate the area identified on the map below as the Whitchurch Neighbourhood Area for the purposes of section 61G (1) of the Act) as I am satisfied that the area is an appropriate area to be designated as a neighbourhood area. I do not designate it as a business area for the purposes of section 61H (1) of the Act as it is not wholly or predominately business in nature.
- a) Name of neighbourhood area: Whitchurch
- b) Map of neighbourhood area:



Reproduced from the Ordnance Survey mapping with the permission of the Controller of Her Majesty's Stationary Office © Crown Copyright. Unauthorised reproduction infringes Crown copyright and may lead to prosecution or civil proceedings. License number 100023334

- c) Relevant body: Whitchurch Parish Council, form the 'relevant body' (for the purposes of 61G(2) of the Town and Country Planning Act 1990)
- 3. I have made this decision in line with the information set out in the 'Neighbourhood Area Designation Application Report'.

Signed:

Lisa Bartlett Divisional Director: Planning Development Decision published: 3rd November 2014